



Is your gateway 1-Stop for visitors to

Is your gateway 1-Stop for visitors to Lake Sakakawea and the West River area

In addition to gas, diesel, propane and large fuel islands that can accommodate campers & boats, there is much more.

Convenience Store Featuring:

- Snacks
- 24-7 Card Pumps
- Clothing & Hardware
- North Dakota Lottery Tickets
- Tourist Information
- Propane & Propane Cylinder Filling



In addition to gas, diesel, propane Plus a food bar with:



CONTENTS

Communities

4	Beulah	37	Parshall
10	Dunn County	40	Pick City
13	Center	42	Stanton
14	Garrison	43	Stanley
16	Riverdale	44	Turtle Lake
16	Coleharbor	46	Underwood
16	Ryder	49	Washburn
19	Hazen	51	Watford City
24	Makoti	53	Wilton
24	McClusky	55	Williston
26	New Town		



Beulah Area

Camping
The south side of Lake Sakakawea has plenty of camping options open for the outdoorsoriented adventurers out there. From Lake Sakakawea State Park near Pick City in the eastern portion of the county through Hazen Bay, Beulah Bay, Dakota Waters and Beaver Bay going West, visitors will have a plethora of choices when picking their perfect camping spot. Call ahead for RV reservations or stop through for primitive camping. You won't regret great times at the lake!

Bring your family out to Beulah Bay and join us for our DWC Family 5K Run/Walk. \$20.00 per person. Registration starts at 9:00 am and race begins at 9:30 am. All proceeds go towards our improvements out at Beulah Bay. Registration forms are available online at www.beulahparks.com or at the Energy Wellness Center. To guarantee a shirt, forms must be turned in by July 10th.

Dakota Walleye 5K

Black Sands Golf Course
The Public course, formerly known as Beulah
Municipal Golf Course, has been in operation
since 1953. Play this 9-hole course twice, and it
measures 6,226 yards and plays to a par 70. You'll find
water hazards, elevation changes, grass, and coal slag
bunkers. Services available are a smoke free lounge, pro
shop, driving range, and putting green. Cart and club
rentals are also available. Call now to schedule your tee
time, (701) 873-2929.

Area Museums

Mercer County Historical Museum is open
Wednesday's 9 a.m.-4 p.m. Or by appointment
by calling (701) 873-5070. This museum takes its
visitors on a trip through time, from the early dental
office, one-room school house, rodeo displays, timeless
wedding apparel, military items and much, much more.
Pfenning Wildlife Museum is the largest individual
wildlife collection in North Dakota that includes 175
animal specimens from around the world. To schedule a
visit call, (701) 873-5253.



Regional Baseball July 27-29

Come down to Goldmann Field and catch a ball game! Several area teams will be competing for the right to advance to the state tournament. Goldmann Field in Beulah has hosted several American Legion and Babe Ruth Tournaments over the years. Facility includes diamond, bathrooms as well as concession area when games are held.

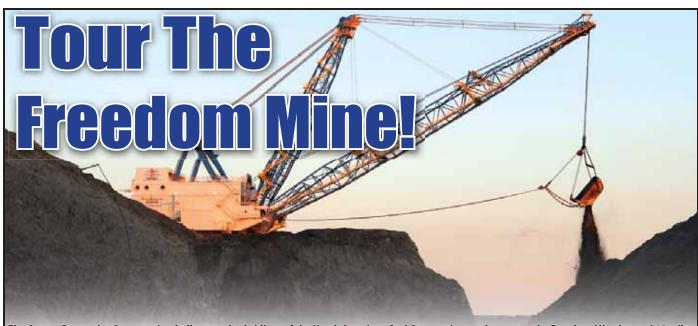




Shop online at www.bronsonsmarketplace.com or download our app

- Self Checkouts for your quick trip to the store
- Large Craft Beer, Wine and Liquor Selection
 - Homemade Sausage and Jerky
 - Caribou Coffee Machine

BRONSON'S Marketplace



The Coteau Properties Company is wholly owned subsidiary of the North American Coal Corporation, and operates the Freedom Mine located 10 miles northwest of Beulah. The Freedom Mine is America's largest lignite coal mine, producing approximately 15 million tons of lignite coal annually.

THE COTEAU PROPERTIES COMPANY NORTHAMERICAN COAL

Call 701-873-2281 to schedule your tour today! 204 County Road 15 Beulah, ND 58523

Dakota Walleye Classic **July 24-25**

Fill your boat's gas tank and stock up on bait. One of the biggest fishing tournaments around happens again this July out of Beulah Bay. Both the numbers of teams and the number of fish caught have been on the rise in recent years, as are the size of the Walleye being reeled in. Register for the tournament early by Calling the Chamber of Commerce, (701) 873-4585, for a chance to win big.

Golden Valley Rally August 15

Car show poker run and street dance with Borderline. 11 am - poker run start 12 pm - show and shine car show 5 pm - extreme bulls - bullriding 8:30 pm - street dance Free will offering lunch More Details to come!

Annual Prom for the Parks August 22

"Prom for the Parks" is a fundraiser event for new playground. Doors will open at 8:00 p.m., Dance from 8:30 p.m. - 12:30 a.m. Full Bar by The Night Owl, Appetizers and Desserts by Bronsons, photos by Professional Photographer Destinee Jensen will be available. Event tickets available at the Energy Wellness Center! Ticket prices are \$60.00 couple and \$45.00 single. Prom Attire Optional but encouraged. More information to follow once we get closer. Call Sonja at 873-5852 for more information. Must be 21 or older for this event.



Dakota Waters Resort



- We Offer -

On & Off Sale Beer **Campgrounds Convenience**Store **Courtesy Dock Concrete Ramp Playground Dockside Gas**

Live Bait & Tackle Event Shelter Fishing License Cabin Rentals Sewage Dump Station Fish Cleaning Station Official Weigh Station

Local Asphalt Airstrip

Paved Access to Our Door

For Information Contact: Dakota Waters Resort, 5803 Beulah Bay Road, Beulah, ND 58523 701-873-5800 · Email: amberkimball127@gmail.com · www.dakotawatersresort.com

Achievement Days August 29-30

The Mercer County Fair Board is hosting Achievement Days as an event with a lot of similarities with a traditional fair. There won't be a carnival but their will be 4-H and livestock presentations.

Riverside Park
Located on nearly 25 acres on the south bank of the Knife River. A series of loop roads provide access to the high school football field, three separate playground areas, horseshoes pits, five picnic shelters, and a frisbee golf course. Riverside Park has bathroom facilities and electrical camping. It is also within walking distance of the Black Sands Golf Club. Beulah has 10 plus parks in city limits.

Energy Wellness Center
Built in April 2018, this state of the art facility provides fitness seekers with year-round activities. Amenities include: basketball court, cardio deck, community room, daycare, golf simulator, group exercise studio, lobby, locker rooms, racquetball court, indoor walking/running track, and weight.



Monday thru Friday 8:30 AM to 5:00 p.m. and Saturday 8:30 a.m. to noon

FIRST SECURITY BANK-WEST



100 Main St. E, Beulah • 873-4301 firstsecuritybanks.com





Yes, we pump your fuel, check your oil and wash your windows ALL FOR THE BEST PRICES AROUND

• Gas & Diesel • Mechanics on duty Monday thru Saturday • Brand Name Tires • Interstate Batteries • Quality Replacement Parts • Engine, Tranny and Major Repairs and Replacement • 24 Hour Towing & Vehicle Recovery

Downtown Cas & Auto Repair

202 E Main St., Beulah • 873-5166

"A Full-Service Station, with Service You Can Trust!"

Patient Centered Medical Neighborhood Here At Home

CARING FOR OUR COMMUNITY:

- Primary Care Services for all ages
- Lab & Complete Radiology Services
- Physical, Occupational, Speech Therapy
- Respiratory Therapy
- Behavioral Health
- Licensed Dietician Education
- General Surgery
- Hospice Care
- Palliative Care
- Worksite Wellness Education and Health Screenings
- Care Coordination for Seniors
- Emergency Care
- Sliding Fee Scale & Charity Care
- Visiting Nurse Services



VISITING SPECIALISTS:

- Audiology
- Podiatry
- Orthopedics
- Obstetrics & Gynecology (OB/GYN)
- Psychiatry
- Cardiology
- Interventional Radiology
- Urology
- Psychology

Please Call For More Information



1312 Hwy 49 North, Beulah • 873-4445 111 E Main Street, Center • 794-8798 510 8th Ave NE, Hazen • 748-2256 220 4th Ave SW, Killdeer • 764-5822

OPEN 7 DAYS A WEEK!

J&M HARDWARE IS YOUR

4 SEASON Shopping Center

Close to Lake Sakakawea and the Missouri River

J&M is a full service hardware store featuring kitchen supplies, including large and small appliances and RV center.



Come checkout our new location with more variety and our expanded hunting and fishing



- Hunting apparel and outdoor gear
- Shotguns, rifles, handguns, ammo with a full selection of shooting supplies and accessories
- Archery equipment
- Fishing tackle and equipment for all-seasons
- Camping/RV supplies





J&M Hardware

1900 Hwy 49 N • Beulah • Phone 873-4318 • Fax 873-4745 Store Hours: Mon.-Sat. 8 a.m. - 6 p.m. • Sun. 12-5 p.m.







THE NATURAL ANSWER TO PAIN



Dr. Travis Voegele 212 W Main St. Beulah

LET'S SEE EYE-TO-EYE ON YOUR VISION CARE




When you need the above services while visiting or enjoying some recreation on South Shore Sakakawea, see the Beulah Professionals. All are in one convenient location on Main Street.

Dunn County



Located 8.5 miles northwest of Killdeer, ND. Killdeer is home to the Killdeer Mountain Battlefield Historic Site, which remembers the Battle of the Killdeer Mountains when General Alfred Sully's troops fought against the Sioux in 1864. The troops were seeking revenge for the Minnesota Massacre two years earlier. Outside Killdeer, visitors will find Bandlands Tr ail Rides and Campgrounds.







372 Main St. Suite 2 New Town, ND Ph: (701) 627-4829; E-mail: ntnews@restel.net



WHY IS IT BETTER IN

CENTER?

City Population of 575, we are only 30 minutes from Mandan, ND. The city has many residential opportunities including homes and lots for sale. We have many amenities and coming in Fall of 2020 is Dollar General! Nearby in the County are Nelson Lake, Cross Ranch State Park, Arroda Lakes, Gun Club, an Autobody shop, and much more! Just 4 miles North of us is the Scientific Center of North America!

Find us on Facebook! www.facebook.com/cityofcenter

Great School! -Grades
Pre-K – 12. Local Daycare

Clinic, Salon, Pharmacy, Churches, Transit Bus, Mobile Veterinarian

9 Hole Golf Course, 24hr Fitness Center, Indoor Olympic size Swimming Pool with zipline and rock wall


Bar & Grill, Butcher Shop, Bars, Gas station, Automotive repair, Machine shop

Ambulance, Sheriff Department, & Rural Fire Department

CITY OF CENTER

312 N Lincoln Ave Po Box 76 Center, ND 58530 701-794-3502 cityofcenter@westriv.com

www.centernd.net





- Slip & Slide Sponsored by Fire Dept.
- EMT Presentation by Oliver Co. Ambulance Contact Stacy Vojacek for information
- Teacher Recognition

Sponsored by local businesses, organizations, churches and Center-Stanton School District.

Oliver County is ·Wind Energy Farms
•BNI Coal Ltd also home to:

- Minnkota Power Cooperative Inc

Places to Go

Oliver County Historical Museum

- Located South and West of Courthouse
- Open Fridays 1-5 p.m., May 30-Sept. 7
- Log Cabin and School House also available for tours

Hazel Miner Memorial

Watch for upcoming event date

Nelson Lake

- Two boat ramps East and West
- Camping
- Fishing
- Water Recreation

Cross Ranch State Park

- Located along the Missouri River, with boat ramp
- Over 13 miles of trails to explore, with access to a 5,000 acre nature preserve
- · Cabins, yurts and a tipi available for overnight lodging-along with 2 campgrounds

Oliver County Gun Club

3730 24th Street SW. Center

701-794-3306

Oliver County Fair

August 6, 7, 8

AD SPONSORED BY: CENTER COMMUNITY CLUB AND OLIVER COUNTY

Center Area



Cross Ranch State Park Open year-round

State park visitor center hours vary by

season.

The state park charges a \$7/vehicle daily entry fee; an annual pass is available for \$35. Cross Ranch Preserve is free and open to the public from dawn to dusk.

Cross Ranch State Park offers a variety of events and interpretive activities throughout the year as well as camping, hiking, fishing and geocaching. Facilities include picnic shelters, a playground and a boat ramp, as well as log cabins, yurts and RV camping (under 35 feet, with showers and flush toilets nearby). Canoes are available for rent; in the winter, visitors can rent snowshoes or cross-country ski equipment.

The Cross Ranch Preserve, adjacent to Cross Ranch State Park, is free of charge and open to the public for hiking, wildlife and bird watching, photography and, in the winter, cross-country skiing. It is also a historic and archeological site, with the remnants of a pioneer homestead and cemetery visible from the trail.

For more information, contact Cross Ranch State Park, (701) 794-3791 or visit tinyurl.com/crossranchstatepark, or Cross Ranch Nature Preserve: (701) 794-8741 or visit www.tinyurl.com/crossranchnaturepreserve.

Square Butte Creek Golf Course Season dependent on weather

The Square Butte Golf Course is located 2 miles East of Center then 1 mile South. It is a hilly 9 hole course and has water hazards coming into play on two holes. Hole #1, a 150-yard, par 3, offers a scenic view and requires a downhill tee shot from the clubhouse. The course features 6296 yards from the Men's tees which plays to a par 72 for 18 holes.

Gas carts are available to rent while walking the course is permitted. Clubs are also available for rent. A full-service bar and restaurant are located on premises.

The pro shop opens at 8 AM most days. Green fees are \$20 for 9 holes, \$26 for 18 holes and \$31 for all day. Please call 794-3623 for more information.





GARRISON

Wally the Walleye
Take a picture by Wally the Walleye at the top of Main Street located in Garrison City Park.
City Park includes playground equipment, a covered picnic area, a band stand and public restrooms.

Lake Sakakawea State Park
Just a 35 minute drive from Garrison located in Riverdale. Horseshoe pits, volleyball courts and picnic areas available.

Bluffs along Lake Sakakawea
Stop by the bluffs along the banks of beautiful
Lake Sakakawea and take in the fantastic views.
Scenic photo opportunities near Garrison Dam or at
Fort Stevenson State Park.

Fort Stevenson State Park
Fort Stevenson has many outdoor activities to keep guests busy all day. Fish for walleyes off the dock at Fort Stevenson State Park. Try and catch a glimpse of a Prairie Dog on the way to the marina. Have you ever ridden a fat tire bike? Bike rentals are \$8 per hour.




Garrison Golf Club

Go golfing at Garrison Golf Club. Beautifully groomed 9-hole course on Hwy 37. \$20 for nine holes. Food and beverages available.

Shooting Range
Outdoor shooting range, but bring a member with you. 10 miles west of Garrison on County Road 37.

N.D. Firefighter Memorial
Go see the N.D. Firefighter Memorial located on Main Street in Garrison right outside the N.D. Firefighters Museum.

Heritage Park
Garrison brings you back to 1905. The park includes early railroad depot, two homestead houses, a log cabin, early schoolhouse, church and an original telephone office. Picnic shelters and restrooms on site. On Trooper Ave, 1 block east of Main Street.



Open Plats
Garrison area provides miles of open prairies to hunt for pheasants, deer, ducks and geese.
Open plats are available for hunting.



The Angel of Hope Memorial
The Angel of Hope Memorial is at Wilderness
Park in Garrison honoring children who have
been lost. Residents and guests are encouraged to visit
the Angel of Hope anytime to place flowers and leave
letters.



Frolf

Play a round of "Frolf" (Frisbee Golf) in Wilderness Park in Garrison in the north east side of town. Bring your own frisbees.









Looking for a great place to live and do business? How about somewhere...

Hwy 83 North on Lake Audubon

- close to Lake Sakakawea,
- that supports small business,
- where you can be active in your community,
- and has year-round activities!

All this and more is waiting for you in



Contact G.A.I.A for more information on how to make Garrison your community 701.463.2631

Pay at Pump

─Riverdale **─**



-Coleharbor-



Wine tasting at Wolf Creek Winery in Coleharbor.

Bird Watching

Grab you binoculars and head out for some bird watching on the trails at Lake Audubon at the Audubon Refuge Center in Coleharbor.

Ryder





Water Tower

Go visit the Harley painted water tower in Ryder, N.D.

GUIDED FISHING TRIPS ON LAKE SAKAKAWEA

Based out of Garrison, ND · bloemendaalfishing.com







Take a picture with Misty, the 7 foot 200 pound stainless steel and brass sculpture located in the town square in Riverdale, N.D.



FORE!

Riverdale, 701-487-3544 Westridge Golf Course, Underwood, 702-442-

25//

The Westridge Golf Course in Underwood and Riverdale Golf Courses are two of the state's best kept golfing secrets, and they're both ready to offer up fine golfing opportunities for the whole family, with just a few tweaks to ensure a safe and pleasurable golfing experience for everyone.

The 9-hole Riverdale Golf Course offers beautiful views of Lake Sakakawea, and there is nothing more enjoyable or relaxing than hitting the links on this challenging course.

Westridge, located along the Highway 83 corridor between Bismarck and Minot, is an immaculate 9/18-hole course that offers a truly challenging golf outing for even the most masterful golfers. The course has beautiful greens even in the harshest, hottest of summers, and includes 18 tees, three water hazards and 25 sand traps.




- Prescriptions Filled in timely manner
- Over-the-Counter & Natural Remedies
- Vitamins & Supplements
- Household & Personal Care Items
- Women's clothing
- Large selection of Home Decor

Delivery Available



Main Street • Garrison. ND • 463-2242



SO MANY THINGS TO DO, SOLITTLETIME RTC supports community events. We'll see you there! Santa Day • District 4 Heavy Weight Womens Boxing Tounament • St Joseph'S Comm Health Foundation Senior Program • Kenmare Country Ag Appreciation • McLean County Fair • Watford City Trail of Treats • Stanley After Prom Party • After Prom - Parshall • Watford City Homefest • New Town Booster Club • Skyfest Over Fort Stevenson • Farm Rescue • Kenmare Dollars For Scholars • Garrison Business Budds • Foundation For Rural Service Youth Tour • Garrison Fire Department Buffalo Feed • Four \$2,500 College Scolarships • Local Cabela'S Nat. Walleye Tournament • Local Easter Seals Good Will Mouse River Loop Envirothon • Beach Party • New Town Library • Garrison Yearbook • Local Fireworks Shows • Basketball Camp • Coop Golf Scramble • Old Settler'S Picnic • Kenmare Ag Appreciation Golf Tournament • McKenzie County Fair • Pool • Makoti Park Board • Lake County Historical Society Heritage Park • Watford City Area Turkey Bingo New Town Yearbook • Garrison Community Chest • Max School Close Up • White Shield /earbook • Goosefest • Giving Hearts • Local 4-H Premium Livestock Sales • Max Roder ssociation • Van Hook Kids Fishing Derby • After Graduation Parties • TAT Victim Servic Pheasants Forever • New Town Chamber Chili Cookoff • Watford City Ribfest akakawea Area Halloween Party • Good Medicine Addiction Summit • Garrison Dollar For Scholars • New Town Santa Day/Parade of Lights • Ryder'S Annual Rodeo • Parshal Promoters • Springfest • Hoofin It For A Cure • ND Market Place For Children • North kota State Fair • Alexander After Prom Party • ND National Gauard Foundation • MHA Nation Aging Services • Watford City USFS/Rotary Fishing Derby • Harvest For Hunge • Max Pax 4-H Club • Max After Prom Party • Plaza Santa Day • Benedictine Living Cente w-Wow • Li'L Wrangler Rodeo • Max Yearbook • The Family on of Commerce • Gooseneck Chapter Of Ducks Unlimited amp Sponsor • Montrail County Fowlers • Johnson Corner elt Foundation • North Shore Plaza Yearbook • NSF erty • Garrision After Prom Party • Sakakawea Church Bek Broadcast • Sanford Health Grea Close Up • Kenmare After center • Guardian Safety Systems • Watford City Commerce • Makoti Halloween • North Dakota Firefighter stival • North Shore Plaza After Prom Party • Watford City coriume Game Cosp repcern • ND Governors Cup • T-Ball Sponsor • Max Steak KeRTC!coop Clean • National Wildlife Turkey Federation Local Chapters llands Gymnastics Sponsor • Local Fire and Ambulance • Senior Centers Internet





19.15 Things To Do In and Around Hazen













Hazen Chamber of Commerce/CVB 701-748-6848 888-GO-HAZEN visithazennd.com

10 Harvest Fest: Sept. 9-12

- Street Dance featuring "One and Done" (Free admission)
- · Corn Hole Tournament · Beer Tasting
- Fleischkueckle Feed
 5K Run/Walk
- Car Show/Rib Rally Vendor BlenderWiener Dog Races Parade
- Quilt Show Inflatables
- Dill Pickle Canning Contest and more!

Music In The Park: Wednesdays

August 12 and September 9 - Heritage Park on Main

Walking Tour of Hometown Heros Veterans Past & Present

4 Rib Fest: August or September

Pitch Fork Fondue: August 18

5 Jam Sessions

1st Sunday of every month TBD • Hazen City Hall

7 Hazen Swimming Pool

- · Zero entry play area
- floating play features
- •165' waterslide
- Diving board
- Climbing wall 701-748-2413

Golfing: Hazen Golf Course 9-Hole Grass Green

hazengolfclub.com

5 Fishing & Boating

· Lake Sakakawea · Harmony Lake

10 Camping

Lewis & Clark RV Park • Antelope Creek RV Park • Hazen Bay Recreation Area hazenparks.com or 701-748-6948

11_o Biking & Walking Trails

Several miles of hard surface paths in and around town

12 Cinema Flix Theater

Twin screen theatre hazentheater.com

18 Kayaking

kayakrentalsnd.com

14 Knife River Indian Villages NHS

- Visitor Center
- Furnished earth lodge
- Hiking opportunities nps.gov/knri

15_o Energy Tours

Basin Electric Power Cooperative Great Plains Synfuels Plant Coteau Properties Freedom Mine Ottertail Power Coyote Station

Hazen Area

Hazen Parks
Although Hazen is a town only about 2,500 people, it boasts a lot of outdoor recreation at numerous parks right within its city limits. Nearly all residents live within a 10 minute walk of a park, where they can sit and enjoy a sunny day while their kids find ample opportunities to play. The parks in Hazen are diverse, ranging from the Riverside Park along the Knife River to the extensive walking/biking trails and playground sets at North Star II Park, from the small yet gorgeous Pocket Park in downtown to the newly renovated and expansive Heritage Park, perfect for outdoor events.

Hazen City Pool
Looking to cool down in the warm summer weather? Come visit the pool, featuring a 165-foot water slide, climbing wall, diving board, and floating alligator, as well as an area for the youngest swimmers with a gradual slope, slide, and dew drop with geysers. Located near the Hazen High School, the pool plans to open in the first week of June this year.







Biking and Hiking
The Hazen area provides numerous opportunities for bikers and hikers to get around. Trails currently run parallel to Highway 200 from near Jimmy's Lounge to the golf clubhouse, as well as from Krause's Market east toward downtown. The city is currently working to connect these trails and fully enclose the town for walking and biking enthusiasts to get wherever they want to go. There are parks located along these trails as well. The Knife River Indian Villages National Park and Lake Sakakawea State Park are also less than an hour's drive away, featuring options for avid hikers.



Hazen Bay Recreation Area
If you want to enjoy the outdoors, the Hazen
Bay Recreation Area, located 15 miles due
north of Hazen on County Road 27, is the ideal place
for you. The campground includes 95 full-site hookups, 25 sites with water and electric service, three sites
with simple electric service, six primitive camp sites for
diehard campers and six rental cabins (4 fully furnished
and 2 primitive). Playgrounds and picnic shelters also
offer locations to relax. Boat ramps and fish cleaning
station are also available for use by boaters and
anglers. Hazen Bay also has two comfort stations and a

convenience store.

of a sunny day.

Harvest Fest

While the big lake north occupies the most attention, there's another prime destination, halfway between Lake Sakakawea and the City of Hazen. Harmony Lake is the result of a recreational lake being established after Coteau Properties finished its mining operations in that area. At 38 acres in size, the man-made lake is stocked with panfish for anglers and has a boat dock for easy access. The winding lake and road alongside also provides a great opportunity for birders, hikers and anyone wanting to take advantage

September 9-12
Harvest Fest is a fall festival that everyone in town can enjoy. Celebrating the start of the harvest season, the festival includes large a variety of events running Sept. 9-12, including a street dance, corn hole tournament, 5K run/walk, wiener dog races, car show, parade, and a variety of different meals, among other attractions. Whatever your interests and your schedule, you'll sure to find something during this jam-packed weekend to welcome the autumn season with a bang.





Music in the Park
June - September

A staple of Hazen's summer life, the community hosts a variety of different entertainers in an outdoor setting (weather permitting) that anyone and everyone is invited to take in. The performances are typically held the second Wednesday evening of each month from June through September at 6 p.m., preceded by a 5 p.m. meal hosted by a local business or organization. The Music in the Park takes advantage of the beautiful Heritage Park shelter (the re-purposed awning of the former hospital building) and a wide seating area.

From illness To wellness

Along with being your complete pharmacy we also have:

- Hallmark Cards & Gifts
- Kodak (photo) Kiosk
- First Aid Supplies
- Boutique Items
- Toys, Magazines & Snacks
- Giftware (collectibles, candles, crystal, etc.)



AZEN

DRUG STORE

PRESCRIPTIONS A SPECIALTY

PHONE 748-2636 Hazen, ND Monday-Friday: 830 a.m. - 6 p.m.; Saturday: 830 a.m. - 5 p.m.; Sunday:

Hazen Golf Course

Located a half-mile east of Hazen on Highway 200, the 9-hole Hazen Golf Course boasts

about 2,800 yards with a par of 35. Don't underestimate the challenge it brings. It features a No. 1 handicap par 3 known as "The shortest Par 5 in North Dakota".











Need cash on the go? As a member of the MoneyPass network, you can access your money for free—nationwide! Use one of our 4 convenient ATMs near you:

- Hazen: Drive-Thru
- Hazen: Krause's Market
- Beulah: Drive-Thru
- Stanton: Breezeway

Member FDIC



A Better State of Banking

BetterState.com

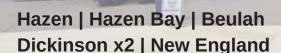
Visit our updated store in Hazen!



We've got your:

- Premium Fuel
- Coffee
- Pizza
- Snack
- Live Bait

and more!







when you sign up!

CINNABON









love your ride; love our new building!

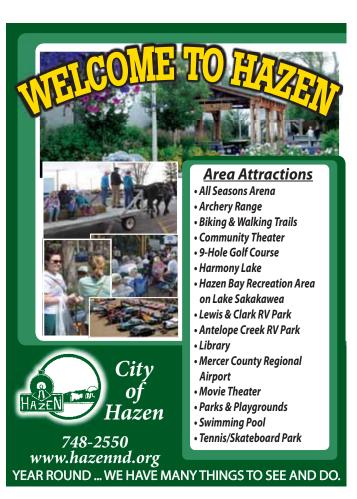
MAINTENANCE | REPAIRS | VEHICLE TLC
BULK FUELS | BULK PROPANE | GAS







709 3rd Ave NW Hazen | (701) 748-3835 fittereroil.com | @FittererOilAuto







-Makoti-

Makoti Threshing Show July 10-12

History comes alive in Makoti the last weekend in Sepetember at the annual Makoti Threshing Show. The event, touted as North Dakota's largest, features more than 300 operating units. Other features include a huge stationary engine display and North Dakota's largest crawler tractor collection.



McClusky

With more than a dozen places to fish in Sheridan County, water depth and winter kill seem to be the only limitations on finding a comfortable place to fish with friends or family, or both. Information gathered from area fishermen and ND Game and Fish website.

Hoffer Lake, just two miles north, one mile west of McClusky on the farm to market road, offers a fishing pier, camping hook-ups and occasional entertainment in local 4-H and other community events.

Walleye, small-mouth bass and northern pike are the dominant fish species with bait use varying between nightcrawlers in the warm months and minnows for ice fishing. There are some bluegill and crappie.

Farther north, is **Hinsz Lake**, which has a "nice" boat ramp. There fishers will find walleye and perch. There is just fishing here, no other niceties except nice rural scenery and peace and quiet. The location is eight miles north, six miles west, one south, six west, seven miles north west of Anamoose.



North of Denhoff, is **Stober Lake**, turn north at the blinking light nine miles east of McClusky on Highway 200 at the Highway 14 intersection; continue two miles north and two miles east to the lake. This lake site also had a "nice" boat ramp, with walleye and perch as fish species.

Check the North Dakota Game and Fish website for other fishing choices in Sheridan and other counties in North Dakota.





Heart of Lake Sakakawea



2020 Calendar of Events

February 1st

Bite the ice on "The Hook" Fishing Derby, Van Hook

Numerous kids and other raffle prizes

Sponsored by KXMC & Clear Channel Communications

July 4th

4th of July Fireworks at 4-Bears Casino & Lodge

Watch fireworks from atop the bluffs, down at the 4-bears Campground or from the water.

August 6, 2020

3rd Annual Food Truck Festival Chow Down in New Town

August 7th-9th

Little Shell Powwow

Held at the Powwow Grounds 4 miles west of New Town Traditional dancing, beautiful handmade costumes.

September TBD, 2020

New Town Fire Department corn feed 5:00-8:00 New Town Library book sale and ice cream social

October TBD, 2020

Co-op Month Event

(Tentative) Apple Festival New Town Civic Center

December 5, 2020

28th Annual Parade of Lights!

Beautifully lit floats parade through New Town Main Street at dark. A sparkling start to the Christmas Season! Commercial and Kids Division.

28th Annual Walk-a-Bout New Town! Take a walk around New Town businesses and sample delicious treats served by participating Chamber Merchants! Holiday sales and specials. Held in conjunction with the Parade of Lights which begins at dark!

22nd Annual Craft Fair

10 a.m. to 3 p.m. at the New Town Civic Center Local artists and bakers!





For more information contact: New Town Chamber of Commerce PO Box 422 • New Town, ND 58763 • Ph. (701) 627-4812

New Town-



The Four Bears Casino and Lodge is located four miles west of New Town.

The Casino opened a brand new events center hosts all kinds of events from rodeos to major national concert tours. The old events center has been remodeled into a Grand Ballroom, that along with hosting major conferences and meetings is used for public events like pay-per-view sporting events and other entertainment.

Currently the casino is open Thursday through Sunday and gaming is limited by COVID-19 restrictions. For more information go to www.4bearscasino.com or call 800-294-5454.

The Lodge added 120 new rooms including two Executive Suites for a total of 205 rooms in 2017. The hotel has a heated indoor swimming pool plus a sauna and jacuzzi. The Bison Room fine dining restaurant features North Dakota Prime Beef, fresh seafood, and classic desserts. The Cache buffet restaurant offers breakfast, lunch and dinner.

The resort has a marina and a C-Store with a large selection of bait and tackle, hunting supplies, groceries and camping supplies. Boat and Jet Ski rentals are available. The RV Park boasts 115 full service hookups.

The casino is home to more than 600 slot machines. Card players can choose between poker and blackjack tables. Players can also try their luck at roulette or craps. The Casino puts on Texas Hold'em Tournaments Tournaments every Wednesday and Thursday at 7 p.m. and cash games Friday and Saturday at 6 p.m. The high stakes area at 4 Bears Casino & Lodge features \$25 to \$250 limit black jack. So if you're a high roller, 4 Bears is the place for you.

The Double Down Lounge has live entertainment every weekend where you can cut a rug on the dance floor.



Beck-Sherven-Foreman American Legion Post 290

352 Main Street, New Town ND • (701) 627-4409

Open to the Public • legion meetings - 2nd Thurs. monthly Always welcoming new members

Beer-Cocktails-Food-Bingo-Music-Fun times-Good people

Three Affiliated Tribes Museum

The Three Affiliated Tribes Museum is located on one of the most picturesque sites of North Dakota. Framed by the legendary Missouri River (now Lake Sakakawea) to the east and north and by historic buttes to the south and west, it is in a timeless corridor of history.

More than 12,000 years ago, early man found this area to be a good camping site, a place to hunt the ancient bison needed for survival. Today, modern man still enjoys camping out and tossing a line or two in the Missouri in hopes of catching his evening meal of mouth-watering walleye.

Dedicated to preserving and interpreting the history and tradition of the Mandan, Hidatsa and Arikara people, the Museum houses a large collection of artifacts, photographs, archives, artwork, oral history and other items of cultural significance.

Exhibits of both traditional and contemporary subjects range from 19th century apparel to modern-day graphic arts. Several monuments are housed outdoors on the lawn of the Museum. These include the Fort Laramie Monument, the Veterans Monument, the Fallen Soldier Monument and the Lewis and Clark Peace and Friendship Monument erected by the North Dakota



BAIT, HOT FOOD, ATM'S, & MUCH MORE!

C-STORES LOCATED AT:

New Town

Ag Retail Center: 99 Coop Street 701-627-3636 ext. 3

C-Store East : 712 1st Street North 701-627-7860

Parshall

3798 72nd Avenue NW 701-862–3136

Keene

209 North Main Street 701-675-2264

Surveyors Association.

The museum will be open by Memorial Day. The hours of operation are from 10 a.m.-4 p.m., Monday through Friday, and 1-4 p.m., Saturday and Sunday. For further information, and limitations on visitors due to the COVID-19 epidemic, contact the Museum at 701-627-4477 or by e-mail at tatmuseum@restel.net. The mailing address is PO Box 147, New Town ND 58763.

Experience History

Two great rivers meet at the confluence of the Yellowstone and Missouri Rivers 22 miles southwest of Williston. Several trading and military forts were built in the area, and steamboats carried furs and gold, soldiers and settlers, and whiskey and weapons in the days of the Wild West.

The Missouri-Yellowstone Confluence Interpretive Center tells the story of the confluence of these two mighty rivers, as well as provides the same magnificent view that Lewis and Clark Expedition members enjoyed when they visited in 1805 and 1806. The rotunda area includes three large murals featuring quotes from the Lewis and Clark Journals, and paintings of the Missouri River landscape by Colonel Philippe Régis de Trobriand, commanding officer of Fort Stevenson near present-day Garrison, N.D. in the late 1860s.

The Missouri-Yellowstone Confluence Interpretive Center (MYCIC) held its grand opening in August 2003.



At Pizza Pie On The Fly,
we offer a variety of
menu items including
pizza, wings, breadsticks,
calzones, pasta, and
housemade dipping sauces.
Our fast and friendly
service, quick delivery
and amazing pizza have
made us a popular and
convenient dining option.

Order Orline or Call us today!

NEW TOWN 221 Main St Suite 101a 701.627.4786

WATTORD CITY 1005 S MAIN ST, 701.651.6732

WILLISTON 1508 2ND AVE. W 701.609.5171 The \$2.2 million center tells the history and prehistory of the area near the confluence of the Missouri and Yellowstone Rivers and includes a 2,000-square-foot permanent exhibit, Trails, Tracks, Rivers, and Roads. The 8,600-square-foot facility was built with local, state, and federal funding. It attracted more than 24,000 visitors from all 50 states and 20 countries its first year.

This summer, on the 20th of every month, Vic Smith "Champion Buffalo Hunter" portrayed by Arch Ellwein, will give thrilling accounts of his life as a scout, guide and hunter. On July 17-20, reenactors portraying the 6th Infantry will be occupying the barracks and have numerous activities throughout the weekend.

Permanent exhibits at the Missouri-Yellowstone Confluence Interpretive Center explore the geography and geology of the area, its prehistoric life, and the impact of people arriving by Trails, Tracks, Rivers and Roads, which is also the name of the exhibits area. Featured in the 2,000-square-foot permanent gallery will be the Lewis and Clark journey, the fur trade era, Fort Buford, and the development of the modernday irrigation and energy industries. There are more than 200 artifacts in the permanent gallery, including a frontier army transport wagon, a steamboat pilot's navigating wheel, and a 1904 Model A Cadillac.

Hours are from 9 a.m. - 7 p.m. daily from May 16 to September 15. Admission is \$5 per adult and \$2.50 per child. School groups: \$1 per /student, adults with students get free admission. Tour buses: \$2 per person for groups of 20 or more. North Dakota Heritage Foundation members and children five and under are admitted free. Admission fee includes admission to Fort Buford State Historic Site.

For more information, phone 701-572-9034 or email: shsbuford@nd.gov.

TDH Fast Foods

344 Main St, New Town 701.627.4495 Mon - Sun: 12:00 PM - 3:00 PM

77011 0011. 12.00 1771 0.00 17



334 Main Street • New Town (701) 627- 2410

244 N. Main St. • Watford City

(701) 444-2410

SoundSpeed Entertainment

701-300-4586 Karaoke & more





Table Throws

starting at \$110²⁴

Viking Screen Prints • Garrison • 463-2566
The Leader-News • Washburn • 462-8126
Beulah Beacon • Beulah • 873-4381
Hazen Star • Hazen • 748-2255
New Town News • New Town • 627-4829
McClusky Gazette • McClusky • 363-2492

Prices are subject to change without notice.



Birding around Lake Sakakawea

North Dakota is a must see destination for birdwatchers from around the world. More than 300 species of birds have been identified in North Dakota, including one of the United States largest and most diverse populations of shore birds and waterfowl, drawn not just by lakes and rivers but by the innumerable potholes that dot the countryside.

Many of the birds of the region are unusual. The sand bars of the Missouri River are home to two endangered species, the least tern and piping plover. The upland prairies have their own treasures including the rare sage grouse, Sprauge's pipit and Baird's, LeConte's, and Nelson's sparrows. Hawks, falcons and bald eagles are common sights circling overhead across the prairie. During the spring and fall a rainbow of warblers pass through as are whooping cranes and massive flocks of snow and Canada geese.

Bird checklists for area parks and wildlife refuges can be found at http://www.parkrec.nd.gov/nature/checklists.html#birdchecklists. One resort that caters to birders is Lunds Landing near Ray. The resort offers birding trails and tours, for more information check out http://www.lundslanding.com/birding.htm. Some of the birds that can be seen at Lunds Landing include Mountain & Eastern Bluebirds, Baird's Sparrow, Least Tern, Piping Plover, Lazuli Bunting, Sprague's Pipit, Rock Wren, Ferruginous Hawk, Common Flicker, Long billed Curlew, and Kingfishers.



- Full Grocery Line
 - Fresh Meat
 - Deli
 - Catering
 - Bakery

Main Street 627-3415



Campgrounds offer wide range of experiences

For those with adventurous spirits who like to get into nature, lounge quietly near it, or jump in and recreate in your own fashion, there are many camping opportunities to do just that near Lake Sakakawea and the surrounding area. Tent campers , cabin lovers and RV enthusiasts alike will find something to like about the local sites. Hunting, fishing, boating swimming, hiking, playgrounds, grasslands, water sports or whatever your passion, look for a campground that fits your needs. It is easy to do. Information is at your fingertips. Call, email, or check out a website. Don't forget that North Dakota Tourism also has a listing of places and things to do. Contact them at ndtourism. com

Contact individual campgrounds for limitations on the number of campers allowed due to the COVID-19 epidemic.

Pouch Point Bay & Recreation Area

Located 16 miles south of New Town on blacktop/gravel road, tent camping, 11 RV sites with electricity, dump site, swimming, fish cleaning station, boat ramp, showers fire rings, boat fuel, concessions, drinking water, fire rings, 3 picnic shelters, and playground are available. Contact 701-421-9729.

New Town Marina

Located two miles West of New Town on highway 23, the Marina has tent sites, 25 RV sites with electricity, showers, a 36 foot boat ramp, docks, bait and tackle, boat fuel, drinking water, fire rings, convenience store, smelt, minnows, nightcrawlers, fish cleaning station, and handicap access. Off-sale available. Contact 1-701-627-3900

4 Bears Casino RV Park
4 miles west of New Town on ND Highway 23.
115 full-service and many primitive campsites,
water, 2 showers, sewer, electricity, boat ramp, security,
convenience store, sheltered picnic tables, fire rings,
swimming beach, and playground. Contact 1-701-6274018. Bait shop 701-627-2849

Van Hook Resort Van Hook Arm
Located 7 miles east of New Town, 2 miles south of Hwy 23 and hwy 8 junction, Season runs April-October. Plenty of tent camping, 100 electric RV sites, two bath and shower houses, two fish cleaning stations, three boat launches with courtesy docks, plenty of boater parking, gas station and convenience store, picnic shelters, playgrounds and more. Reservations accepted. Contact 701-627-3377.

Powwows

The rhythm of drums calls to the soul as singers raise their voices with words that are as ancient as the hills or young as a new child. From the muted tones of the traditional dancers to the kaleidoscope that makes up the costumes of the fancy dancers, Powwows are a feast for the senses.

The Mandan, Hidatsa and Arikara people have lived in the Missouri River Valley for centuries. The powwows are a connection to that past when peoples from hundreds of miles around came to the river to trade and celebrate the prairie's abundance. Powwows are also a time for special ceremonies to welcome new members into families and clans and remember those who have passed away.

Every reservation community on Fort Berthold holds at least one powwow during the summer. Powwows generally start Thursday evenings and go all day Friday and Saturday. The largest powwows on the Fort Berthold Reservation are:

Four Bears Annual Powwow

4 Bears Casino and Lodge May 23-29

Twin Buttes Celebration

June 14-16 Twin Buttes, ND

Santee Lucky Mound Celebration

June 20-23 Parshall, ND

White Shield Celebration

July 12-14 White Shield, ND

Mandaree Celebration

July 18-21 Mandaree, ND

Little Shell Celebration

August 9-11 New Town, ND



Stay in an authentic Earth Lodge

The tribes of the Upper Missouri, the Mandan, Hidatsa and Arikara, built great cities centuries before Europeans came to North America. The River was sacred to the people and was also center of trade that stretched from the Gulf of Mexico to what is now Canada. In these cities, the people lived in Earth Lodges, buildings framed with huge cottonwood logs from the river and covered with finely woven branches and hides. Then the lodges were given a thick covering of the rich prairie soil that held back winter's biting chill and stayed cool in the heat of summer.

Today, tourist can experience the hospitality that Lewis and Clark enjoyed on their Voyage of Discovery and be welcomed at an Earth Lodge Village. Six miles west of New Town, on the shore of Lake Sakakawea, sits a small Earth Lodge Village that recreates those historical moments. The Village has six family sized lodges that can be rented and is also home to tipi encampments. The large ceremonial lodge which was completely rebuilt over the winter hosts storytelling and other cultural events.

Visitors can also drop in for a cultural tour, hiking, kayaking or horseback riding. Bikes and kayaks can be rented as well. The Earth Lodge Village is also the

host of the exciting Warrior of the Plains race every summer. Visitors can also learn from the village's traditional garden, which grows ancient varieties of beans, corn, sunflowers and other traditional foods.

For more information or to rent one of the earth lodges, contact MHA Tourism at 627-2243 or email info@mhatourism.com.

Corner Liquor

New Town • 627-4448




9 Holes • Restaurant • Bar • Pro Shop Cart & Club Rentals • Putting Green

Wed. Men's Night • Thurs. Ladies Night Mon. League Night

New Location: off HWY 1814, W in new 23B Bypass (Old Entrance on HWY 23 is closed) • New Town • (701) 627-9407

New holes will be ready for play in mid-June 2019





Take a scenic road trip

Running through the heart of the regions rich history and its current oil boom, the Killdeer Mountain-Four Bears scenic byway tells the story of North Dakota.

Starting in the south on the banks of the Heart River near Manning, Highway 22 runs north to Killdeer, where Cowboy Country and Oil Country meet. Killdeer offers fishing and hiking at the Lake Ilo Wildlife Refuge. Travelers can wet their whistle and get a hearty meal at the Buckhorn Saloon. Just north of Killdeer is the Killdeer Mountain Battlefield State Historic Site which commemorates a battle fought on July 28, 1864, between troops commanded by General Sully and a gathering of Teton, Yanktonai, and Dakota (Sioux) Indians.

Some of the most picturesque Badlands scenery can be found at Little Missouri State Park. Most of this primitive park is accessible only on foot or horseback. Wind, water and sand ... these components sculpted North Dakota's wildly rugged Little Missouri Breaks Country. Called "Mako Shika" or "where the land breaks" by the Sioux, these unusual land formations offer the state's most awe-inspiring scenery. The park is located 15 miles south of Mandaree.

Just north of the park, the byway winds north through rugged badlands crossing the Little Missouri River at Lost Bridge. The Lost Bridge was built in the early 1930s. A road to the bridge was not paved until twenty years later, hence the name. The Lost Bridge was dismantled and replaced in 1994. A plaque and a piece of the old bridge have been installed on Highway 22 near the new ridge as a memorial.

Mandaree is the hub of the West Segment of the Mandan, Hidatsa and Arikara Nation. There are many cultural events throughout the summer. Updates on what events will be held and which are canceled due to the COVID-19 epidemic can be found at www.facebook.com/westsegmentpr.

The trip concludes at Four Bears, on the shores of Lake Sakakawea. Stops at the end of the road include the Three Affiliated Tribes Museum, the Four Bears Casino and Lodge, Four Bears Water Park, the spectacular Four Bears Bridge and the Crow Flies High Butte Scenic Overlook. Just across the bridge is historic New Town, with dining options including Pizza Pie on the Fly, Subway Better B's, JC Java Coffeeshop, Teddy's Lounge, TDH Cafe and more.

Check www.dot.nd.gov/travel-info-v2/travel-info. htm for road conditions before starting your trip.





Kennbeck's

Main Street
New Town, ND
627-4424



Because Your Comfort Matters.

At Little Missouri Inn & Suites we understand when guests stay with us they do so because we offer an experience unlike any other in western North Dakota.

Newly Designed Rooms

Providing both comfort and style to relax in, not to mention the incredible amenities we offer that travellers want most.

Perfect for Work & Play

We're your destination for relaxing and taking a break with family while on the go, or simply unwinding after a long days work.

Here for You!

Contact us to let our team of friendly professionals help you discover a better way to stay!




TO VIEW A VIRTURAL TOUR AND BOOK A ROOM: Watford City. ND

701.842.6262

www.watfordcitylmis.com

New Town, ND

701.627.4488 www.newtownlmis.com



TO VIEW A VIRTURAL TOUR AND BOOK A ROOM:

www.newtowntrs.com or call 701.637.4488

www.watfordcitytrs.com or call 701.842.6480

MORE THAN A PLACE TO STAY...

At Teddy's Residential Suites we believe in creating an environment where guests feel as comfortable as they would in their own home.

WHERE STYLE MEETS COMFORT

Our newly designed luxury suites are tailored specifically to provide the very best in accommodations, including separate living and sleeping areas, a complete kitchen, and luxurious furnishings for an unmatched level of comfort and style.

LONG & SHORT TERM LODGING

Whether for a single night or an extended stay, let our team of friendly professionals help plan your next visit. We offer onsite-meeting rooms, along with a host of amenities and our very own South Park lounge to make your time with us as pleasant as it is relaxing.

ENJOY YOUR STAY IN THE BAKKEN!

We invite you to experience the best that Teddy's Residential Suites has to offer and look forward to serving your needs, because we believe we're more than a place to stay...we're a place live!

Business Center • Meeting rooms • Guest laundry Fitness room • Pool & spa • Flat screen TV with DIRECTV® And our very own South Park Lounge



305 2nd Ave NE Parshall, ND (701) 862-4444

At Taco John's®, we serve traditional Mexican food—with a twist. By fusing bold American flavors with south-of-the-border spice, we've defined our signature menu. From our trademark Potato Olés® and freshly prepared tacos to our infamous breakfast burritos and made-in-house tortilla chips, you'll always find something to crush your craving. Come see why our customers become life-long fans.

MON: 7:00 AM - 11:00 PM TUE: 7:00 AM - 11:00 PM WED: 7:00 AM - 11:00 PM THU: 7:00 AM - 11:00 PM FRI: 7:00 AM - 11:00 PM SAT: 8:00 AM - 11:00 PM SUN: 8:00 AM - 11:00 PM

Visit at Taco John's Parshall today!









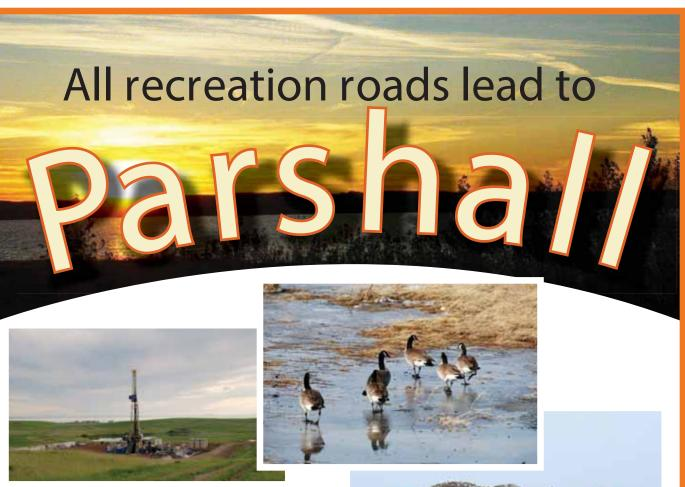
Rockview

307 3rd St NE Parshall, ND (701) 862-3242

Monday-Friday 9:00 am – 5:00 pm Saturday-Sunday Closed

Fast, friendly and professional prescription services, plus great prices on your favorite household, personal care and convenience products.





Area Attractions

- Paul Broste Rock Museum
- Doc Blatherwick Municipal Golf Course
 - Recreation Areas
 - Lake Access
- Fishing & Hunting Guide Services
 - Restaurants
 - Various Main Street Businesses
 - Motel & Camping
 - Cultural Events
 - And more!





Parshall Promoters • PO Box 384 • Parshall ND 58770 www.parshallnd.com

Parshall

Van Hook and Parshall Bay are an angler's paradise

The Mountrail County Park Board maintains the Van Hook and Parshall Bay recreation areas on the north shore of Lake Sakakawea. Van Hook Resort/Traynor Park and Parshall Bay recreational areas offer a wide variety of amenities.

While there are restrictions on groups and gatherings because of the COVID-19 epidemics, docks and ramps are open for fishing. Contact the campgrounds for availability of site and the current status of the campgrounds.

Located on the Van Hook Arm of North Dakota's Lake Sakakawea, Van Hook Resort is your destination for summer fun! With over 100 electrical RV sites and nearly unlimited tent camping, you are sure to find the perfect place to spend a relaxing weekend. The Resort is three miles south of the junction of North Dakota Highways 8 and 23, six miles east of New Town.

Van Hook is a recreational campground that is perfect for weekend getaways with family and friends. Amazing fishing draws guests from around the state and nation. Great amenities will ensure a memorable vacation.

No boat? No problem. Acres of shoreline make "The Hook" an ideal place for shore fishing. Fishermen can bring in walleye, catfish, small mouth bass and northern pike without setting foot in a boat. However, if boater access is what you are looking for, you will find three well maintained boat ramps with plenty of parking.

Van Hook offers the following amenities: swimming beach, basketball & volleyball courts, horse shoe pits, picnic pavilion, multiple boat launches, plenty of boater parking, a huge playground, fish cleaning stations, ADA boat loading ramp, ADA personal lift, courtesy docks, bathrooms with hot showers, a water kiosk, bait and tackle shop, gas station, grocery store fishing boat rentals, stand up paddle board rentals & more!

For more information check out the website, www. vanhookresort.com or email vanhookresort@live.com or call 701-627-3377.

Fishing, of course, is the lure to Parshall Bay. However, there is so much more to do at this great hideaway, consider it for an extended weekend.

Camping and other water-related activities is what Parshall Bay is all about. In addition, for a change of pace from the water-related activities, there's a nine-hole golf course 10 miles away in Parshall to challenge you and don't forget to drop by the world-renowned Paul Broste Rock Museum while you are in town.

To get to Parshall Bay from U.S. Highway 83, go west on N.D. Highway 23, turn south on N.D. Highway 37, go two miles and turn right on 37th Street Northwest. Follow that road 10 miles and the bay is on the north side of the highway.

Parshall Bay Campground has a Pavilion which is located in the main park. It is great to use for large family reunions, parties, etc. There is a small charge for the use of it so it can be reserved .The park also has an RV dump station that is available to campers of Parshall Bay Rec Area, as well as seven camp sites with water hookups and electricity.

There are also 50 electrical camp sites available in the park along with lots of primitive camping available for those who want to rough it.

Parshall Bay Rec Area has some long-term seasonal camping spots available for rent and they can be reserved by contacting the park manager at 701-862-3362 or by emailing (parshallcmpgrnd@restel.com).

For additional information, please log onto (www. parshallbay.com) for details on visiting this out-of-theway treasure.

Parshall Bay Recreation Area & Campground

9 miles west of Parshall on road. Tents, 7 full services RV sites, electric and water, 56 RV sites with electric only. 3 boat ramps and complimentary docks, showers, vaulted toilets. Two fish cleaning stations, dump station, and large pavilion for group parties. Do not take reservations. First come first served.

Deepwater Bay Bed and Breakfast

16 miles south of Parshall on Hwy 1804. Four rooms with King beds that can accommodate eight guests, one guest house with complete cooking facilities that accommodate 10 guests, three guest houses that accommodate up to six people, bunkhouse that accommodates five and a campground with shower and fire pit. Contact 701-743-4454 or ronna@deepwaterbay.com.



Broste Rock Museum

Like a rock, the Paul Broste Rock Museum has anchored the northwest region of North Dakota, drawing visitors to the Parshall community from all over the United States, Canada and around the world. The museum was the brainchild of Paul Broste, a local farmer, artist and collector. He began his rock collection at an early age and did much of it during the 1920s and 1930s, though interest in purchasing rocks was dim.

Built of natural granite quarried from the area, construction of the rock museum began in 1964. The entire structure was done with volunteer labor and on June 3, 1966, the museum opened its doors for the first time. As the story goes, Broste acquired only the finest rocks from all over the world. They were cut, ground and polished into spheres and slabs and eventually put on display.

Paul saw his museum as a way of displaying his paintings, conceptual sculptures, pen-and-ink illustrations, poems and philosophies, as well as his rocks. He called it his "Acropolis on a Hill."

The grandest of his conceptual sculptures is seated in the Infinity Room. Over a period of two years, he formed the tall structure with steel from his farm, bending the material with no heat to form the balance tree. The tree is home to a number of valuable

formations and according to Doris Jacobson, if anyone were to start taking the spheres off, Broste's "universe" would topple.

While a flawless rose quartz, a waterfall of Arizona petrified wood and even a meteorite from the world above are housed in Paul's collection, the single most valuable piece is his crystal ball. Broste traveled to Brazil to purchase it and Jacobson said a number of collectors would love to have it. With a worth that has been said to be up to \$1 million, it is known as the star of the collection.

Second most valuable are the gypsum curls from Big Bend, Texas. The large slab is one of two pieces brought out of a cave. The men who transported it had to break the piece into two. One piece rests in the Smithsonian Museum of Natural History in Washington, D.C., and one piece calls Parshall its home.

Contact the City Auditor in Parshall at 862-3459 for information on opening dates and times due to the COVID-19 epidemic.

North City Park

North City Park Located near the Broste Rock Museum in Parshall, Check for campsite availability. parking spaces, 2 picnic shelters, playground and walking path. Contact 701-862-3459.



Swing a clubThe North Shore of Lake Sakakawea offers

many golf courses for players of every caliber.
The Links of North Dakota is breathtaking setting and its immaculately manicured course. It is one of the purest examples of links style golf ever built in the United States. This natural, rolling true links in a truly magnificent setting along the bluffs and banks overlooks Lake Sakakawea. In true links fashion, uneven lies and wind will challenge every aspect of your game.

Please contact the golf courses listed for restrictions on play and groups due to the COVID-19 epidemic.

The Links of North Dakota is not merely for the highly skilled golfer, 5 sets of tees ranging from 5,249 to 7,092 yards will accommodate players of all ability levels.

5153 109th Avenue Ray, ND 701 568-2600 or 866 733-6453 www.thelinksofnorthdakota.com

Parshall's Doc Blatherwick Municipal Golf Course

is a nine-hole with artificial grass greens course that offers fun for golfers of all skill levels.

Parshall, ND 58770 Phone: 701-862-3459

The 9-hole "Edgewater" course at the Edgewater Country Club facility in New Town, North Dakota features 3,278 yards of golf from the longest tees for a par of 36. Edgewater Country Club has a brand new clubhouse on the bluffs overlooking Lake Sakakawea. Kitchen hours are 8 a.m.-9 p.m. Sunday through Tuesday and 8 a.m.-10 p.m. Wednesday through Saturday. The bar is open until 11 p.m. The course is open 8 a.m. to dark daily.

New Town, ND Phone: 701-627-9407

newtownedgewater@gmail.com

Eagle Ridge Golf Club located in northeast Williston on the banks of the little Muddy River, boasts an 18 hole public golf course with wide open rolling fairways. Course open 8 am to 7:30 pm, Grill open for lunches and dinners.

Williston, ND 58802-4125 Phone: 701-572-6500 jeri@eagleridge.com

http://www.golfateagleridge.com/

The Williston Municipal Golf Course and Clubhouse hours of operation during the regular season will be 1 hour after sunrise till dusk. Tee times can be made 48 hours in advance to secure your reservation. The amenities include 9 Holes, Driving Range, Locker Storage and Cart Rental.

822 18th St. East Williston, ND

Phone: 701-577-1321

http://www.willistonparks.com/WMGC.html

The 9-hole Fox Hills Golf Course in Watford City, North Dakota features 3,002 yards of golf from the longest tees for a par of 36

Watford City, ND

P: (701) 842-2074 or city parks 701-577-8100

Ray Municipal Golf Course is a beautiful 9 hole golf course run by a local non-profit organization. Contact the clubhouse for more information on clubhouse rental or for a tee-time. Ladies Day – Wednesdays Men's Stag – Thursdays

For more information, see Ray Golf Course on Facebook or phone 701-568-3549 Golf Course Road

Ray, ND

Tioga Golf Course. Bring your golf clubs to Tioga and enjoy the challenging nine - hole grass green course. The par 36(mens) and 39(womens) course is located one mile northwest of Tioga. Rental carts are available. Womens night is every Tuesday and Mens night is every Wednesday. Open mid-April until the snow flies. Clubhouse Hours are 2:00 p.m. to dusk weekdays and 10:00 a.m. to dusk weekends.

Tioga, ND Phone 701-664-3822 or 701-664-2807.

Brendle's Bay

Located 9 ½ miles west of Parshall. 10 cabins, 6 open year round, 85RV sites with water, sewer and electric, shower facilities, convenience store, bait boat and camper storage, fish licenses, daily, weekly and monthly rates. Contact 701-862-3611

North Dakota Gold Campground

84 site park, spacious sites, 20,30,50 amps available, heat risers with water, gravel roads, 2 vehicle parking, free wifi, on site propane, laundromat, wash, dry fold service available.

Contact ph: 701-203-3520 or register online at northgoldrypark.com

Saddle Rack Saloon

Great, local bar with outdoor seating 3740 72nd Ave NW, Parshall (701) 862-3237

Pick City

Lake Sakakawea State Park
If you want to experience many opportunities for water fun and recreation, then Lake Sakakawea State Park is the place for you. Boating, fishing, swimming, trails, or simply relaxing in the sun or shade are all possibilities for your enjoyment at this sprawling park along the edge of North Dakota's largest lake.

Garrison Dam

The largest dam in North Dakota provides fantastic views for those driving over it.

Situated between Pick City and Riverdale on North Dakota Highway 200, the dam separates Lake Sakakawea from the Missouri River and produces tons of energy. Tours are available Thursdays, Fridays, and Saturdays throughout the summer.

The dam is also home to the Garrison Dam Fish Hatchery, where visitors can learn about the life cycle of many North Dakota fish and take walks on two nature trails along the Missouri River. The hatchery and visitor center aquariums are open daily from Memorial Day through Labor Day and by appointment, year round.



Downstream Campground May 15, 2020 – September 14, 2020 The Downstream Campground is located on

the East bank of the Missouri River below the Garrison Dam, which forms Lake Sakakawea. The area offers a wide variety of recreational activities, including boating, fishing, hiking, mountain biking, sailing, scuba diving, bird watching, and hunting. In the winter time the area offers cross country ski trails and bow hunting opportunities.





Stanton Home of sakakawea

It's Mercer County's oldest city and serves as its county seat, nestled at the confluence of the Knife and Missouri rivers.

But there's so much more.

It's a community surrounded by agriculture and industrial opportunity in the heart of Coal Country, yet bordered by untouched prairie waving in the North Dakota wind. It's a community blessed with access to unparalleled hunting grounds and unmatched lake and river fisheries. It's neighbor to Knife River Indian Villages National Historic Site, the home of Lewis and Clark's famed Shoshone guide, Sakakawea.

It's a friendly community with plans for the future, but whose heart lies deeply entrenched in the area's rich historical significance.

Visit Stanton, and let good ol' hometown hospitality put a smile on your face.

- Arrowhead Collection (Courthouse)
- Camping Facilities w/Electric Hookups Boat Ramp
- Comfort Station
- Mercer Co. War Vets Memorial
- Hiking Trails
- Cross Country Skiing
- Playground/Swimming Beaches
- Bird Watching
- Fish Cleaning Station
- Library Internet Access
- RV Disposal Site

Two Rivers Festival August 15 & 16

Saturday, August 15 7:30-9 a.m.....Walk/Run - starts at Stanton Park, registration at 7:30 a.m. 9-11 a.m.OSLC Bake Sale at Civic Center 10:30 a.m. Bike Races - Harmon Ave. Time to be determined Garden Tractor Pull at the Pad - Call Andy Miller 301-0662 12-4 p.m.....Inflatables in the City Park - Sponsored by Park Board 5 p.m.Parade Line Up - Arthur Street - near school building TBA......Horseshoe Tournament in the City Park - Registration starts at TBA \$10/person entry fee - sponsored by the Park Board - Cash Prizes - shoes will be provided. 7-8:30 p.m.Bingo - Civic Center 9 p.m.-1 a.m. Free street dance - featuring "Slamabama" All Day - T-shirts, Chuck Wagons, Snacks & River Run for cold beverages

Sunday, August 16

10:30 a.m.Community Church Service at Leon's Place on Harmon Ave. 11:30 a.m. Community Potluck Picnic at Leon's Place TBA.....Ranch Rodeo at Two Rivers Arena - Registration starts at TBA.

Holiday Fair Dec. 5th Visit Knife River Indian Villages





For more information contact: City of Stanton 745-3202 www.stantonnd.com

Stanton

Knife River Indian Villages

Open year around

Home of Sacagawea, the famous Shoshone woman who accompanied Lewis and Clark on their expedition, Knife River Indian Villages is a historic location featuring both the sites and artifacts of the Native American tribes that lived there: the Mandan, Hidatsa and Arikara. The park is open year round, but features special attractions, guest speakers, interactive exhibits and shows, and unique events through the summer.

Sakakawea Park

Situated along the Knife River, Stanton's Sakakawea Park is expansive, featuring several shelters and playground sets all spread out ideally for potential socially-distant activities or for larger group gatherings. There's good shore fishing along the riverside for anglers. The city now also has a public access site to the Missouri River just to the east of the actual town, at the former Stanton Station's dock.

Two River Festival

August 15 and 16

Located along the meeting of the Missouri and Knife Rivers, Stanton has a rich history which the community celebrates each August. This year, a variety of activities and fun for all ages is planned for Aug. 15 and 16. The festival will include a walk/run, bike races, garden tractor pull, parade, horseshoe tournament, bingo and a street dance, all on Aug. 15. The festival wraps up with a community church service and potlock Aug. 16, as well as a ranch rodeo.

Arroda Lakes

Located in the hills east of Stanton along Alt. Highway 200, the West and East Arroda Lakes are small, deep lakes opposite a scenic overlook giving a majestic view of the Missouri River Valley towards the town. West Arroda Lake features a boat ramp, and anglers can expect to catch a variety of fish, including Largemouth Bass, Northern Pike and White Crappie.



Your Touchstone Energy Partner





Daily Lunch Menu!

7999 51st St NW, Stanley, ND (701) 628-7771

Stanley

History, art come alive in Stanley

Drive down any street in Stanley and you'll be greeted by tiny historical figures. On just about every corner, the fire hydrants have been painted to represent characters including Abraham Lincoln, Lewis and Clark and Sakakawea.

A modern artist is making history in Stanley. Renowned sculptor Arnie Addicott works in his studio producing impressive bronze bulls, horses and riders. One of his pieces, Arena of Discovery, adorns the George Bush Presidential Museum and Library at College Station, Texas. He created a huge sculpture that welcomes visitors to the Cowboy Hall of Fame in Medora. Most often, his pieces are half life-size, but he also produces smaller scale items for display. Recently, Addicott has expanded his studio to allow more room for a showroom, open to the public. His studio is located South of the Hwy 8 and 23 intersection on hwy 8 (701)628-2462. www high-prairie- bronze-studio.stanley.nd

The Sybil Center, a former Presbyterian church, is an excellent example of tudor style architecture with Romanesque influences. It was built in 1928. The building was renamed in 2003 after Sybil MacDonald who brought the joys of music to hundreds of Stanley's young people during her long pianoteaching career. The building is now host to musical programs and other arts, humanities and educational programs.

On the south side of town along U.S. Highway 2 is the permanent collection of history in Flickertail Village, a rebuilt townsite with a school, a train depot, a church and other buildings. The structures are fitted with fixtures recovered and restored from similar buildings around the northwestern part of the state. Cars, tractors, rail cars, clothing and school desks are authentic. Even the windmill is real, drilled and erected using traditional methods. www. sibylcenter.org for schedules of upcoming events or current information.

The best day to visit Flickertail Village is Sunday. Private tours and special openings are always available with a call to (701)628-2326 626-2670 or (765) 432-8700.

At Dakota Drug on Main Street, visitors can relax on stools that spin and enjoy a world famous Whirl-a-Whip, a blended ice cream concoction.

Regis Theater, a 1950s theater run by volunteers shows movies on weekends.

Wilson Park on N.D. Highway 8 offers an opportunity for children to enjoy the jungle gym and other playground equipment. The park also boasts a double horseshoe pitching station and volleyball and basketball courts. Adjacent to the park is the Ray

Rude Outdoor Swimming Pool.

Open year-round is the Ina Mae Rude Aquatic Center, a state of the art therapeutic and exercise pool facility located on 8th Avenue Southeast, adjacent to the south end of the Mountrail Bethel Home. It houses a 1,120-square-foot wheelchair accessible pool with men's and women's locker rooms.

For more information, check out Stanley online at www.stanleynd.com.

City Campground
City Park, Main Street, 12 electric campsites, drinking water, dump station, picnic tables, restrooms, showers Fees: RVs \$15 per night, \$100 per week, Tent \$6, \$31.50 per week Maximum stay is 7 days. Playground nearby. Contact 701-628-2225.



Convenience on the go

301 12th Avenue SE Stanley, ND 701-628-3835

- Open 5:00 AM to 11:00 PM every day
 - Gas and diesel available at every pump pumps open 24/7
- Liquor hours 8:00 AM to 11:00 PM Monday -Saturday, 12:00 PM to 10:00 PM Sunday
 - Full beer, wine, and liquor selection
 - ATM available
- Snacks, pop, F'real, slushy drinks, fountain pop, coffee, grocery items, auto items, oil, and additives
 - Grab & Go Burgers, chicken sandwiches, chicken strips, hot dogs, appetizers, breakfast bagels, croissants, muffins, biscuits & gravy, calzones, and more coming soon!

Turtle Lake

Brush Lake RodeoSaturday of Labor Day

The annual rodeo held at Brush Lake, north of Mercer, on Saturday of Labor Day weekend, features bull riding and saddle bronc riding for junior and senior divisions, and mutton busting for youth and a lunch stand on site. Contact persons are Randy and Karen Zinke: 701-447-2242.

Turtle Lake Wildlife Club
Located just a few miles north of Turtle Lake
and a few miles east of the Lake Nettie Wildlife
Refuge, the Turtle Lake Wildlife Club offers clay target
shooting Sunday and Wednesday nights. The club also
sponsors hunting contests throughout the different
seasons, including a "Big Buck" contest and furbearers
contests.


The Pavilion at Brush Lake

Built in 1958, the Pavilion is a large steel multipurpose building located on the south end of Brush Lake along the lake shore just 5 minutes north of Mercer, North Dakota.

The Pavilion is owned by the Mercer Brush Lake Community Association and is rented out for use as a restaurant, bar and event center during the summer and a boat storage facility in the winter.

There is a large parking lot available, a number of sheltered outdoor picnic tables, a walkway leading down to the water, a playground with new equipment and the facility is heated throughout.







UNDERWOOD

Energized



Westridge Golf Course – Spring, Summer, Fall
Underwood Swimming Pool – June – August
McLean County Speedway May – August
McLean County Fair – June 11-13, 2021
MidSummer Classic – June 27
Go Loco for Local – October
Home Town Holidays – December 5



MidSummer Classic



Westridge Golf Course


Visit our web site at www.underwoodnd.net to learn more about the dynamic and entrepreneur-friendly city we call home.

Targeting Growth, Beauty, Well-Being, Education, Vibrancy, and Variety.

Come build with us!

ENERGIZED






McLean County Fair



McLean County Speedway







Underwood

Untamed beauty at Audubon
Audubon Wildlife Refuge is an untamed, wild and amazing place for bird watchers to spot some of their favorite elusive winged wonders, as the refuge features an auto tour route that traverses around the lake. The refuge, made up of nearly 15,000 acres of native prairie, grasslands and wetlands, is home to several different beautiful species of waterfowl and other birds.

The gravel road winds along the lake and through pot hole regions, which are often nesting areas.

The managers at Audubon focus their efforts on managing the land to meet the needs of waterfowl and other migratory birds (swans can often be seen making their home on Lake Audubon), threatened and endangered species and resident wildlife. It's not only birds that make their home on the refuge, as numerous wildlife can be seen making their homes or their way through the refuge, including deer, antelope, fox, coyotes, and even the not-so-occasional moose. The Audubon NWR is also an excellent place

The visitor center at the refuge is fully accessible and features several exhibits, including the history of John James Audubon and the Refuge history. Visitors may enjoy the one-mile, self-guided nature trail, an eight-mile drive tour, or if they've got some time, they may want to stop at one of the photography blinds to capture some photos of the local wildlife.

to find several different species of reptiles, amphibians

Classic Car Show
June 27

and insects.

The annual Midsummer Classic car and motorcycle show is getting bigger and better each year, bringing in some of the state's coolest tricked out hot rods and motorcycles, all vying for top honors. This year's Classic, set for June 27, includes a parade starting at noon which leads directly into a car show that lines Underwood's Lincoln Ave. While taking in the car show, folks will have plenty of other entertainment to choose from, including an audio competition, whack-a-car, a burn-out/loud pipe, a frozen T-shirt contest. Not leaving the kids out, there's a Kidzone featuring free tattoos and face painting right in the middle of things in downtown Underwood. The Classic features two bands this year, Moments Notice and Tripwire. By deadline, the MidSummer Classic car show was still scheduled to go forward, with an official determination set for June 1.

McLean County Speedway 222.mcleancountyracing.com

The McLean County Speedway in Underwood has some of the hottest stock car racing in North Dakota, and the small-town/big-time speedway has a summer of rip-roaring events stacked up for the 2020 racing season. The accommodations for the fans and racers are always improving with more grandstand space, a new concessions area with modern restrooms, and a larger, improved pit area.

McLean County Speedways Classes in 2020 will be Sport Mod, Stock Car, Hobby Stock, Trophy Class, along with A-Mod and Late Model Specials all located in Underwood, North Dakota. Multiple 200lap endurance events will also run throughout the season. This is a place where all racers and fans are welcomed to come together and enjoy dirt track racing. Give this smalltown track with big-city racing excitement a try – you won't be disappointed.

The racers had to postpone opening race night, and at deadline were still working on being able to run most of the 2020 race season. For more information, check out the McLean County Speedway Facebook page.



Check out the earth movers

701-442-5751

Visit the Falkirk Mine near Underwood for a tour of the current mining operation. Compare the size of the vehicles you drive, or even the largest piece of machinery you've ever driven, with the vehicles that are driven (or "walked" as in the case of the immense draglines) in the massive mining operation.

June through August, walk-in tours for small groups are welcome. Large group tours are by appointment only. To ensure the mine is open for tours, please call ahead of time.

If a tour isn't available, often the massive equipment, including the drag line, can be seen right along US 83 at Underwood.



From illness to wellness!

703 Main, Washburn, ND Store - 462-3527 • Pharmacy 462-8174

9 a.m. to 6 p.m. - Mon. to Fri. 9 a.m. to 3 p.m. - Sat.



North Dakota's Largest Tackle Shop

"Upper Midwest's **Fishing** Component

Headquarters' 2001 E. Bismarck Expressway

Bismarck, ND Mon-Fri 8 to 8, Sat 8 to 5

701-222-3092 1-800-880-4665

- Marine Accessories
- Trolling Motors
- Rods & Reels
- Salmon Tackle & Equip.
- Complete Fly Fishing Dept.
- Fishing Components
- Molds & Melting Equip.
- Complete Ice Fishing Dept.



Check out the Bears

Keep an eye out for the bears at Pioneer Park in Underwood. If you see one, don't be afraid to get a little closer – it won't bite. The hand-carved bears are part of the décor of the city park that's located just as you drive into Underwood on Cty. 14. The bears recently underwent a transformation of sorts, changing from brown bears to black bears as an anonymous painter gave the bears a fresh, new "coat" this spring.



McLean Family Resource Center

24-Hour Crisis Line **462-8643**

- Domestic violence advocacy
- Sexual assault advocacy
- Victim witness advocacy
- Crisis intervention
- Information and referrals
- Food pantry
- Clothing outlet



website **mcleanfrc.weebly.com** email **mfrc@westriv.com**

All services free of charge and confidential.



Washburn

Frisbee golf

For a cost-free way to spend some time, check out the frisbee golf course at Washburn's Riverside Park. Great for all ages! Bring your own frisbees.

Interpretive Center

The Lewis & Clark Interpretive Center is open Tuesday through Sunday each week from 10 a.m. to 5 p.m. through the end of September. The center features interactive displays to help visitors of all ages get in touch with history.

Fort Mandan

After taking a look at the historical items at the Interpretive Center, drive over to Fort Mandan and live it. The site is a recreation of what the real encampment would have looked like when constructed by the Lewis and Clark expedition in the 1800s. Guided tours of the facility are offered, with historians on site to educate visitors.

> Museum Monday-Saturday

The McLean County Museum, located on Main Avenue in Washburn, provides visitors with a look into local history through artifacts, art, photos and much more. The museum staff also share background information on historical sites throughout Washburn, including the Sioux Ferry and Joe Taylor Cabin. The museum is open 10 a.m. to 4 p.m. Monday through Friday and Saturdays from 1-4 p.m. between May and October, or by appointment. Admission is free, but donations are welcome.



Diesel repair **Engines • Tires A**lignments **Transmissions**



Self-service Car & Dog Wash

Full Service Auto Repair

615 Burleigh Rd, Wilton • 734-6011 • robisrepair.com

Fishing pier

The family fishing pier is open for anglers all summer long! Don't have a boat to go out fishing? Pay a trip to Riverside Park and do some fishing from the pier. No cost to fish.

Youth Camping

All summer

With camps ranging from fishing to livestock, and with activities including cooking, photography and science experiments, there is sure to be a youth camp that fits your interests. Camps, which vary from overnight stints to multiple-day adventures, begin in early June and run through August. Registration is open now, with early bird discounts available. Visit www.ndsu.edu/4h/camp for more.

Seaman

Visit the six-foot tall steel recreation of Lewis & Clark's faithful companion. The statue of Seaman the dog is located at Fort Mandan north of Washburn. It's a great photo op for all ages!



The Washburn Family Clinic provides full-range Family Practice services including:

- · Physicals, including annual exams, sports physicals, DOT exams
- · Well Women exams, participants in North Dakota's Women's Way
- · Acute illness care
- Chronic disease management, diabetes care, heart disease, high blood pressure, asthma and more.
- Routine Well Child exams.
- · Immunizations for children and adults
- Full lab and x-ray services including ultra-sounds and DEXA Scans
- · Physical Therapy services, evaluations for sports injuries, post-hospital care and post-surgical therapies

The Washburn Family Clinic accepts all insurances including Medicare and Medicaid. We refer our patients to St. Alexius and Sanford Medical Center for specialist care.



Washburn Family Clinic
1177 Border Lane • Washburn, ND 58577

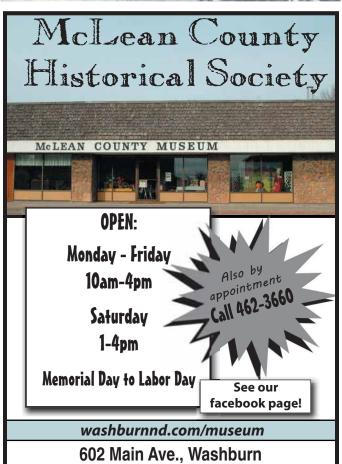
701-462-3396

Painted Woods Golf Course

Area golfers can enjoy tee times throughout the day, then some food and fun inside at the Painted Woods Clubhouse. The course hosts weekly Women's and Men's nights, along with a senior league for those 50 and older. A twilight rate is offered for tee times after 3:30 p.m., and there are several golf scrambles for those looking for competition. For more details, contact the Painted Woods Golf Course at 701-462-8480 or www.paintedwoodsgolf.com or stop by during golf season.

Farmers Market Fridays starting June 19 Come to the Lewis & Clark Interpretive Center every Friday during the summer to check out fresh, locally-grown produce from area farmers. The market is open from 4-7 p.m. every Friday from June to September, then from 3-6 p.m. every Friday in October.









Proud member of the MoneyPass ATM Network! Download the MoneyPass Phone App to find a surcharge Free ATM near you!

Proudly serving you since 1919!

Watford City

Remember the Pioneers

The Pioneer Museum of McKenzie County packs a whole lot of history into a small area.

From the exhibit on the last lynching in North Dakota to the replica of a pioneer home, the museum accurately depicts a large part of Watford City's and McKenzie County's history.

Visitors can follow the lives of the pioneers through a series of 14 historical wall panels that chronicle the dreams and aspirations of the first farmers, ranchers and townspeople to come to the area. Learn why whole families chose to leave their homes and settle in a new, wild country. Experience the joys and hardships of early life on the Great Plains.

You will be surprised to see a few new things at our museum especially the expanded (doubled the size of this area!) and renovated lower level where we are largely exploring the economic development of McKenzie County. New and featured oil history exhibits showcasing then and particularly now (nothing else like this in the State of North Dakota), and of course the ranching and farming history with a then and now twist. We did not forget the kiddos! An area where they can learn about farming, seeds and the Very Hungry McKenzie County Caterpillar! There are a couple finishing touches that will be added, but largely completed.

Add the fully stocked gift shop to the Pioneer Museum experience and you will have a very enjoyable time! Whether you are shopping for your self or a gift; we have many book titles(adult and children), Pride of Dakota products which include jams and jellies, bread and soup mixes, candies and much more. We also stock Theodore Roosevelt National Park items, t-shirts, Carrie Carson Pottery, and Barb Boltz Crafty Products. So lots to take a peek at! And of course...ICE CREAM!

The Parlor, on the upper level of the museum, has all the comforts of home. It includes an Honor Display dedicated to the Pioneer Women of McKenzie County. Some of the exhibits in the Parlor include Clothing Styles of Yesteryear, Prairie School, Sewing and Quilting, Homestead Living and an Old Time Photo Collection. On the lower lever there is a traveling exhibit room and displays on Early Farming and Ranching and Oil and Gas Exploration.

A special exhibit documents one of the darker moments in the county's history. Charles Bannon murdered the Albert Haven family in February 1930. He was taken from the local jail by a mob and hanged from the Schafer Bridge on January 29, 1931. This was the last recorded lynching in North Dakota.

The museum is located in the Long X Visitors Center, Corner of U.S. Highway. 85 South & West, Watford City. Stop by Grandma's Pantry & Book Corner on the main floor of the Visitor Center. Open 10 a.m.-6 p.m. Monday thru Saturday. Admission is \$2 for adults and \$1 for children. Group rates and special passes are available. For more information call 701-444-2990.

See the prairie like Lewis and Clark

More than 200 years ago, the first representatives of the United States to officially visit the region found pristine vistas of rugged badlands. Eighty years later, a bookish New Yorker fell in love with the same rugged country and the cowboys who called it home. The country that so amazed Lewis and Clark and so inspired Theodore Roosevelt can still be found in the Little Missouri National Grasslands.

Covering more than a half million acres, the National Grasslands are a treasure that is home to bighorn sheep, elk, antelope, mule deer, falcons, eagles, sharp tail grouse and prairie dogs. The grasslands offer hiking, camping, horseback riding, photography backpacking and biking.

Developed parts of the grasslands including most of campgrounds were closed this spring because of the COVID-19 epidemic. The Dakota Prairie Grasslands continues to monitor the COVID-19 situation. Updates to the status of the campgrounds can be found at the grasslands' Facebook page, www.facebook.com/ Dakota Prairie Grasslands/.

The McKenzie Ranger District Office at 1901 S. Main in Watford City (701-842-8500) bn is a gateway to a world that many don't realize still exists. The National Grasslands now has five designated horse trails that offer trips that last the day, overnight or an entire week.

A detailed map of the grasslands can be purchased at the Ranger District Office or from the McKenzie County Tourism Bureau at 100 2nd St. SW, Watford City, 800-701-2804. The Tourism Bureau's email address is info@4eyes. net. The Grasslands is on the web at http://www.fs.usda. gov/dpg/. The district office phone number is 701-842-2393 or 701-227-7837



- · Hair Salon
- · Beauty Store
- · Hair Removal Service

701.444.2084 | 409 2nd St NE, Watford City



810 3rd Ave SW, Watford City, ND (701) 842-6800

www.thewatford.com

The Watford is a newer hotel located in downtown Watford City, ND convenient to restaurants and entertainment.

Experience a fine mix of luxury and value with a choice of room types to match your needs from family vacations to long term stays.

Bennet Campground
109 5th St. SW, Primitive campground, pets welcome, US Forest Service. May to October 701-227-7837

Juniper Campground
Theodore Roosevelt National Park 208 scenic Drive, Watford City, 58854. 701-623-4730
Category: Campground and RV Park.

US Forest Service Campgrounds
1901 A Main Street, Watford City, ND 58554.
www.fs.fed.us/visit/destinations/us or FS Office
701-842-2393

Tobacco Gardens Resort and Marina

4781 Hwy 180 phone 701-842-4199 or tobaccogardens.com

Restaurant (menu online) suggests reservations, convenience store, gas, bait shop, electric, tent and primitive spots available. Sewer dumpsites and fresh water available. Open year 'round.



Arrow Wood RV Park

12597 Zoe Road, Watford City 58854 701-541-206-7816

Open 24 hours Sun-Mon. family friendly, pets welcome

Check, debit and cc payment methods, Campgrounds RV parking, lodging available.

94

McKenzie County Heritage Park Open Friday May 29 through Labor Day

Our hours of operation are Wed – Sun 10:00 am – 6:00 pm. Come and enjoy our Farmers Market beginning July 26th through September. Every Thurs evening 5:00-07;00p. Enjoy the live music and burgers while you shop. Our big day of celebration is our Heritage Day Festival.



- 24 Hours A Day


Enjoy our many laundry services right here in Watford City, North Dakota!

- Same Day & Next Day Laundry Service
 Available M-F
- Drop Off Greasers Laundry Services
 Free Wireless Internet Access
- Sitting lounge with flat screen TVs & Games
- Open 7 Days A Week

 Laundry Attendant Hours: Mon-Fri 7AM-4PM

1101 2nd Avenue SE Watford City





-Wilton

Park
Daily
If you're looking to relax outside, the Wilton
City Park and pond are open to the public daily and
feature a walking path and benches, along with access
to the pond. Watch the waterfowl gather from a cozy
spot in the sun or shade all summer long.

Youth fishing
Children under 18 years old are permitted to fish the Wilton City Pond free of charge.
Anglers can bring home any fish they catch.

Shooting range

Daily
Open from sunrise to sunset daily, the Wilton
Mine WMA Gun range is perfect for local sharpshooters.
The outdoor range is available for pistol and rifle
shooting all year long and located conveniently
amongst several North Dakota cities.





VINYL BANNERS

We also make banners for any occasion 13 and 18 oz vinyl 10 oz mesh, fabric, and many more.

Contact us for details



Viking Screen Prints • 463-2566 The Leader-News • 462-8126 Beulah Beacon • 873-4381 Hazen Star • 748-2255 New Town News • 627-4829 McClusky Gazette • 363-2492



We are a locally owned and operated Coke distributor servicing Northwest ND and Northeast Montana.

Williston

Camp with Lewis and Clark

Lewis and Clark State Park is situated on one of the upper bays of Lake Sakakawea. The rugged buttes of the North Dakota Badlands display a towering backdrop to one of the state's best recreation areas.

The park is named for the Corps of Discovery explorers, Meriwether Lewis and William Clark. The expedition camped nearby on April 17, 1805, and an interpretive trail marker has been placed within the park to commemorate their historic journey through North Dakota.

North Dakota State Parks will be open this summer, however contact individual parks or the state Parks and Recreation Department for any restrictions or limitations because of the COVID-19 epidemic.

Lake Sakakawea offers excellent fishing for walleye, sauger, and northern pike and boating opportunities. The park also offers a swimming beach with washed sand. Two rare fish species, the pallid sturgeon and the prehistoric-looking paddlefish, can occasionally be found in the lake's western reaches.

The campground features electrical connections and wireless internet access. A comfort station has showers and bathroom facilities.

Lewis and Clark State Park has two cabins available for rent. These camping cabins each sleep 5 people bunkbed-style. Each is equipped with air conditioner, lights, heat, fan, and a deck. No cooking is allowed inside, but a grill and picnic table is located outside of each cabin. The cabins do not have showers, sinks or toilets, but most are within a short walk to a campground comfort station. Camping cabins are generally available from the weekend before Memorial Day weekend to the end of September.

The park also boasts three picnic shelters, with room for 64, 96 or 128 guests.

The park also has a concession store for camping foods and necessities.

Lewis and Clark State Park is renting 40 slips at its marina. For any questions about slip rentals please contact the park directly.

Lewis and Clark State Park is located 19 miles southeast of Williston on Highway 1804. Reservations can be made by calling 800.807.4723. For more information online at Parks and Recreation: http://www.parkrec.nd.gov/parks/lcsp/lcsp.html or call 701-859-3071.

Fort Union Trading Post

Fort Union Trading Post National Historic Site has canceled the annual Rendezvous, but visitors can still and come and visit one of the West's most imposing historic sites.

On the spacious plains in 1828, near where the mighty Missouri and Yellowstone Rivers joined, John Jacob Astor's American Fur Company built what became its most famous fur trade post. Although called a fort, the post was neither a government nor a military installation, but a privately owned commercial establishment founded to engage in business with the Northern Plains Tribes. Built at the request of the Assiniboine nation, Fort Union Trading Post, then called Fort Union, quickly emerged as the Upper Missouri's most profitable fur trade post. This trade business continued until 1867, giving rise to a uniquely diverse, peaceful, and productive social and cultural environment that helped make Fort Union western America's longest-lasting fur trade post.

A century later, following decades of periodic attempts to preserve Fort Union's legacy, local citizens and historians launched a sustained campaign to preserve the historic fort site and rebuild the post. At their urging, the National Park Service acquired the site in 1966. Two years later, archaeological excavations commenced and continued into the early 1970s. Today's Fort Union is a reconstruction based in part on the archaeological evidence recovered during those and later excavations completed between 1986 and 1988. Rebuilt to its appearance in 1851, at the height of the Indian and fur trades, the fort offers a place that helps illuminate the Indian and fur trades'—and the post's—role in shaping the land and culture of the Upper Missouri region and the Northern Great Plains.

Big Country RV Park

Pet and family friendly, graveled lots, spacious parking, free wifi,50,30,20 amp hook ups on site mgmt 24/7, new tiled showers, heated water riser, maintenance staff, video surveillance 24/7, full hook ups, new washing machines, Hours: MF 9 am to 5pm, Sat, 9am to noon, Sunday closed. Quiet hours 10 pm to 7am phone701-609-6429

EDITORIAL/DESIGN/PRINTING SERVICES PROVIDED BY BHG, INC.

91 N Main St. • PO Box 309 • Garrison, ND 58540 • 1.800.658.3485 • 701.463.2201 • www.bhgnews.com

This publication was designed and produced by BHG, Inc. No part of this publication may be reproduced, except with permission of BHG, Inc. BHG, Inc. is not responsible for errors or omissions. The advertisements and listings in this publication do not imply any endorsement by BHG, Inc., all were accurate at the time of publication. Check for changes in hours and locations before traveling.

If you have suggestions or questions about this publication contact us:

1.800.658.3485 • 701.463.2201 • news@bhgnews.com





Be Legendary.[™] INTERPRETIVE CENTER





Take a break where Lewis & Clark did.

10 A.M. - 5 P.M. DAILY **CLOSED MONDAYS** CLOSED SUNDAYS AND MONDAYS OCT 1 - MARCH 31

@LewisandClarksFortMandan









Corner of US 83 and ND 200A, Washburn, ND • 877.462.8535